

Global Disaster Information Marketplace: A Concept

Albert J. Simard

Presented to: United Nations World Conference on Disaster Reduction January 18-22, 2005

1



Finding the Right Information



There are some excellent disaster Web sites

Sharing Information

Some order is emerging,



Most sites are hard to find

We need a structure for disaster information



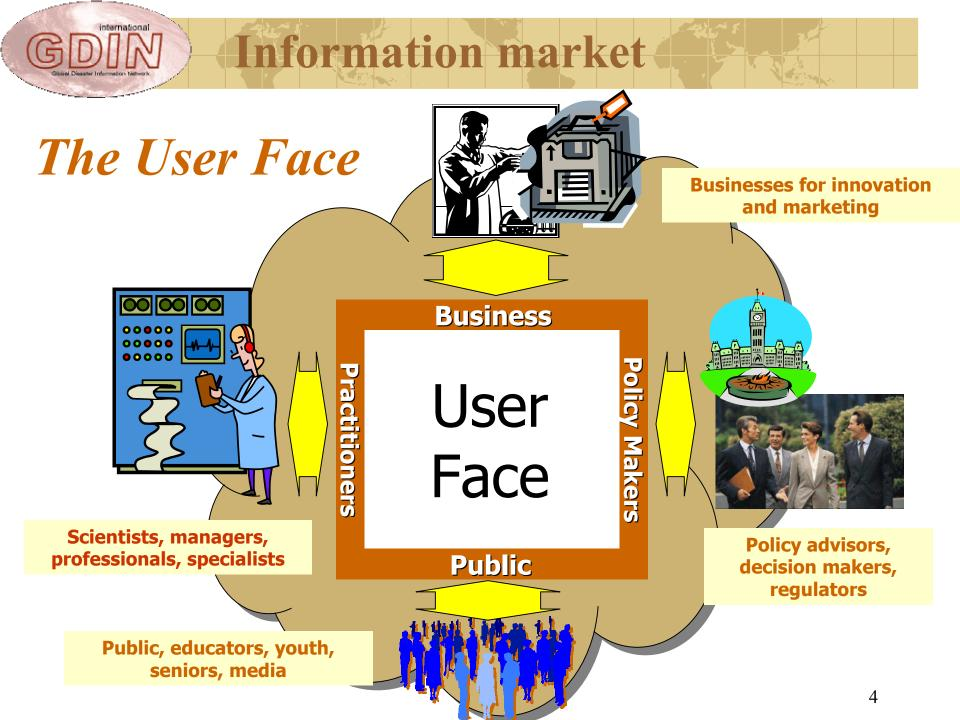


A Business Model:

Supply (Providers) Demand (Users)

Information market

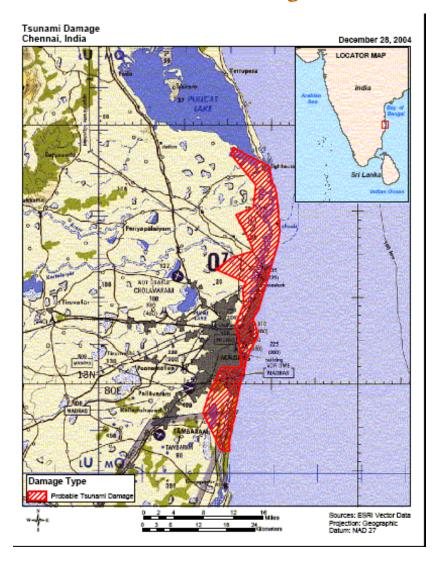
Providers and users connect through an Information Market

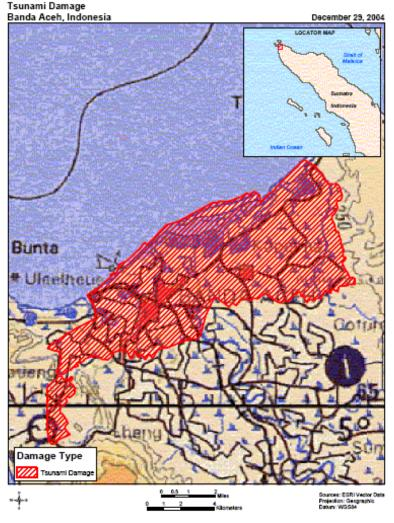


Information market

General Information

international





Information market

Information for Practitioners

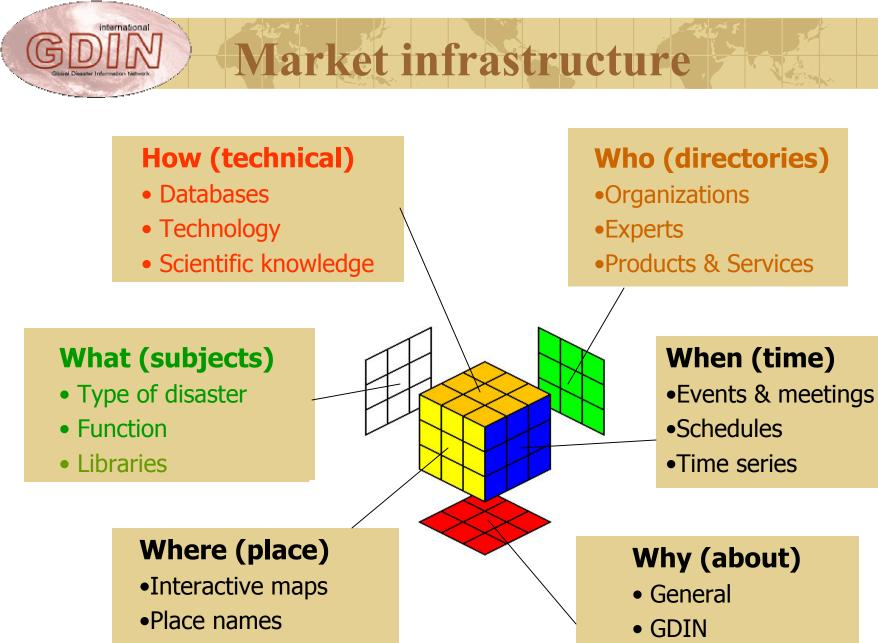
international

Great Bear Lake



Fire Monitoring, Mapping, and Modeling System

Shape	Point	Point	Point	Point
Latitude	65.595	65.595	65.595	65.595
Longitude	-117.918	-117.918	-117.918	-117.918
Mmdd	716	717	718	719
Province	NT	NT	NT	NT
Ecoreg	68	68	68	68
Т	14	17	18	19
Rh	44	45	48	50
Wd	274	173	176	174
Ws	1	10	8	6
Рср	0	0	0	0
Ffinc	86	87	87	88
Dmc	58	60	63	65
Dc	314	320	327	334
lsi	2	5	4	4
Bui	79	82	85	87
Fwi	10	17	16	16
Fbp	C1	C1	C1	C1
Сfb	0	0	0	0
Tfc	1.0	1.1	1.1	1.2
Hfi	6	70	47	60
Ros	0.0	0.2	0.1	0.2
Rep_date	20000716	20000717	20000718	20000719
Pass	day	day	day	day



•Latitude & longitude

Management

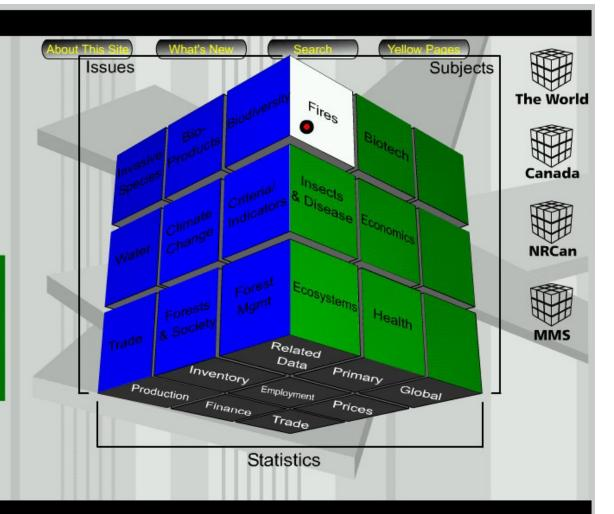


Market infrastructure

Prototype Cube Design

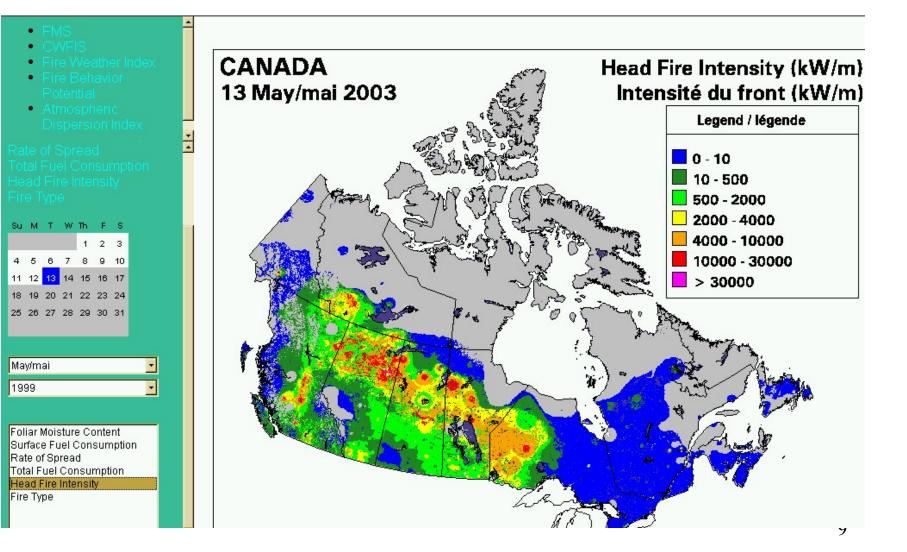
Menu

Canadian Wildland Fire Information System (current maps and statistics)



Canadian Forest Fire Portal

international



Market infrastructure



international

Additional Information

Complete presentation

Full proposal

Contact coordinates

http://www.gdin.org

Thank You