The Capacity Building on Flood Hazard Maps (The Activities of Typhoon Committee-HC)

Integrated Flood Risk Management through Approach Knowledge Sharing and Capacity Building Systems

World Conference of Disaster Reduction 20. January. 2005

HONG, IL-PYO
Korea Institute of Construction Technology
REPUBILC OF KOREA

Contents of Presentation

- Introduction of TC
- TC-HC Activities
- Background and Schedule of Flood Hazard Map Project
- What is Flood Hazard Map
- 2004 Seoul Workshop
- FHM from Members
- Korea Case
- Conclusion and Remarks

Introduction of TC

- UN/ESCAP · WMO Typhoon Committee
 - Established 1968
 - Mitigate Typhoon related Disasters
 - 10 member countries in West-Pacific region(1968)
 - 14 members (since 1998)
 - 3 major components
 - Meteorology
 - Hydrology
 - Disaster Prevention and Preparedness (DPP)

TC-HC Activities

- Member countries are implementing various projects under the framework of Regional Cooperation Project Implementation Plan (RCPIP)
 - Implement Integrated Flood Risk Management through Approach Knowledge Sharing and Capacity Building Systems
- 9 RCPIP Projects are being implemented by several member countries;
 - China, Japan, Malaysia, Philippines, and Republic of Korea

Background of Flood Hazard Map Project

- Pilot project on the preparation of inundation and water-related Hazard Maps (leading by Japan)
- Workshop in Manila, July 2002
 - > Introduce FHM by Japan
 - Explanation of Hazard Mapping Manual
 - Nomination of Pilot Area

What is Flood Hazard Map

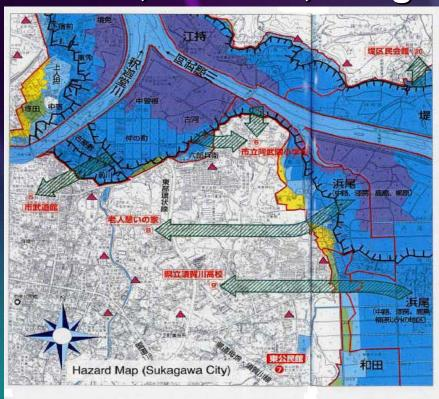
Information of FHM

Inundation area and depth

Evacuation routes, shelters, dangerous spots,

etc...

Example of Japan (Sukagawa City)





Schedule for FHM Project

July 2002 Workshop in Manila

- Explanation of Hazard Mapping Manual

Nomination of Pilot Area

Sept.

Mar. 2003 Participation in WWF3, Japan Workshop in China

- Inundation Record (Prediction) Map
- Warning and Evacuation System Sep. 2004 Workshop in Seoul
 - Field Training in Pyontaek City

Future Schedule for FHM Project

Feb. 2005 PWRI Training of Flood Hazard

Mapping

2005 Workshop in Malaysia

- Revision of the Manuals for each country

Expansion of the projects to other river basins

2006 Workshop

- Project evaluation

The purposes of producing Flood Hazard Maps

- For local residents:
 - To promote proper and prompt evacuation actions by providing them with prior information of flood risk and evacuation
- For local municipalities:
 - To promptly and smoothly accomplish evacuation of residents using FHM to reduce human losses


2004 Seoul Workshop

ESCAP/WM0 TYPHOON COMMITTEE

Workshop on Living with Risk

Dealing with Typhoon-related Disasters as part of Integrated Water Resources Management

20-24 September,



Convened by: UNESCAP ESCAP/WM0 Typhoon Committee Ministry of Construction and Transportation (MOCT), Korea Korea Institute of Construction Technology (KICT), Korea Korea Water Resources Corporation (KOWACO), Korea Ministry of Land, Infrastructure and Transport (MLIT), Japan Infrastructure Development Institute (IDI), Japan Sponsored by: ESCAP/WMO Typhoon Co KOWACO

Overview of Seoul Workshop

- International Symposium
 - MOCT adopted new format combined international symposium and workshop
 - > Invite Meteorologists



- Workshop
- Presentations, Discussion, Panel
 - Field Training on Flood Hazard Mapping

Field Training in Seoul WS

Date: Sep.22 2004

AM: Field Survey PM: Mapping and Presentation

- Place: The Anseong River with cooperation of Pyeontaek City
- Inundation Map: KIWE/KOWACO, Korea

Training Method

- Asian Disaster Reduction Center's Town Watching (Group Training)
- Manual: IDI's FHM Manual

Field Study An-Seong River / Pyongtaek City



Group Mapping and Presentation



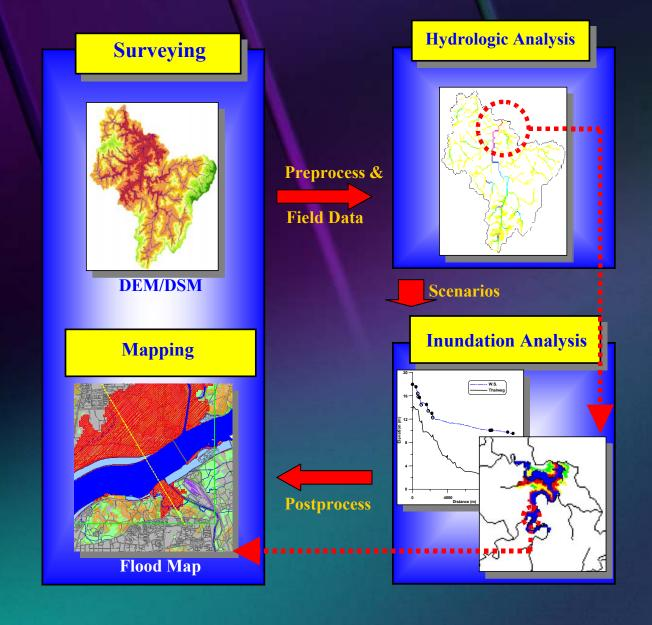
Construction of Flood Hazard Map





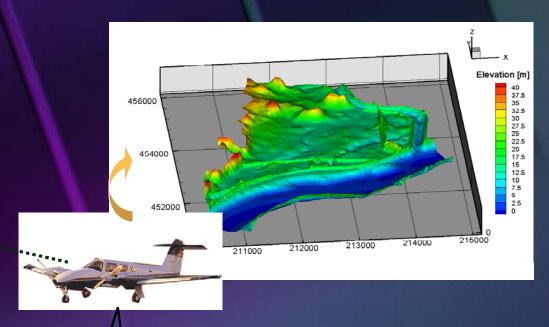


Procedure of Flood Mapping/ Korea



LiDAR Surveying//Korea





GPS Base Station


•2.7 point in a 1m by 1m grid

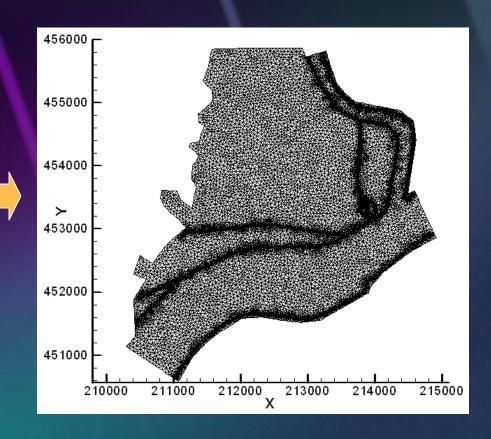
•Less than 20cm error of ground elevation

Hydrologic Analysis//Korea

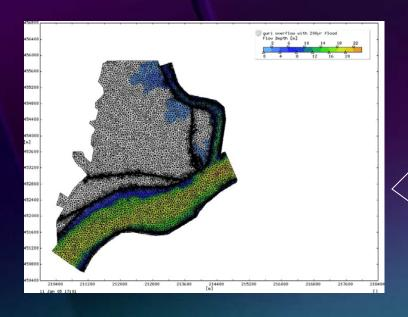
- Estimation of design flood
 - Rainfall-Runoff Modeling for the area with short history record of flow discharge
 - Clark Unit Hydrograph Method using the using SCS Curve Number and effective rainfall method
 - Huff rainfall distribution 3rd section
 - Recurrence year of 100, 200 and 500 years

Inundation Analysis//Korea





Post Processing//Korea







Conclusion and Remarks

- Forecast and warning of inundation to the public :
 - Forecast and warning of inundation to the public will be available with the development of Flood Hazard Map.
- Planning evacuation and relief of the residents:
 - The residents can learn emergency actions from the flood evacuation maps
 - The people in charge of disaster prevention can use the maps for planning the disposition of evacuation places and routes, and other facilities

Conclusion and Remarks

- Inducing appropriate land use :
 - In the past, most of the land use planning has been setup without consideration on the vulnerability to the flood damage.
- Evaluation of river works:
 - By analyzing the decrease of inundation damage, which can be achieved by river works, economic benefit can be assessed. Planning evacuation and relief of the residents

Conclusion and Remarks

- Flood insurance:
 - The map can be used to settle down the flood insurance for the local residents in the vulnerable areas.

- The activities of TC-HC encourage many member countries to develop and implement the FHM for practical purpose and provide good references.
- Evidence of Knowledge Sharing and Capacity Building System of TC

